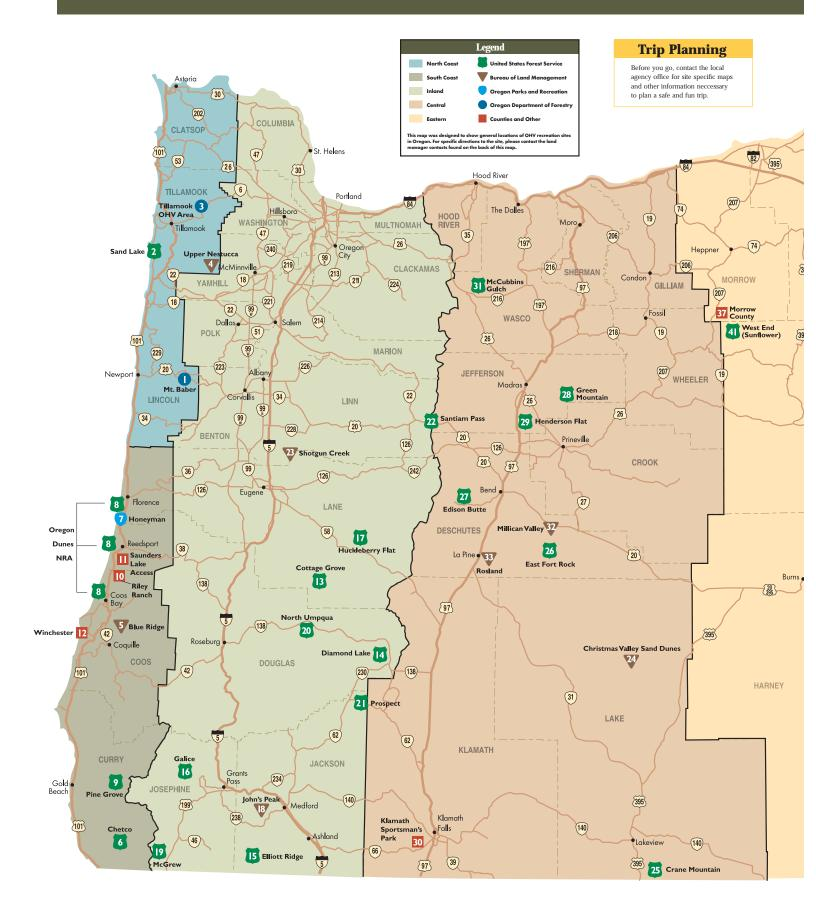
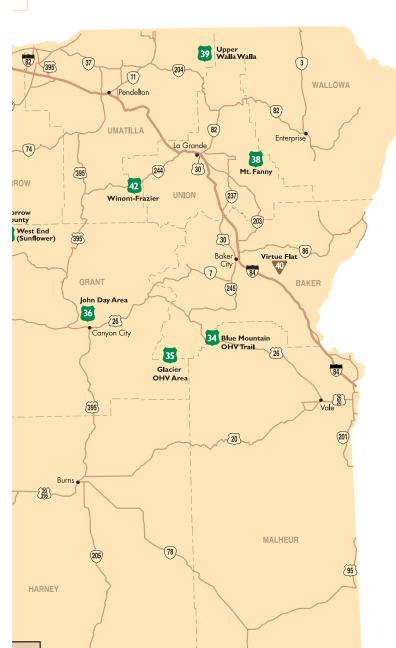
# **OFF HIGHWAY VEHICLE OPPORTUNIT**



# INITIES IN OREGON

For more information:

# 1-800-551-6949 http://atv.prd.state.or.us



95

# **Recreation Permits**

Be aware that some areas may require a day use permit. Each site has its own policies governing rates, locations, and activities covered. Please contact the local land manager to see if the site you want to go to requires a pass (see below).

Pass/Permit	Type of Pass/ Where Required	Cost	How to Buy/ Get More Information
Oregon State Park Day-use Pass	Day-use in 26 state parks	Per Vehicle: Annual - \$25 2 year - \$40 Daily - \$3	1-800-551-6949
Oregon Coastal Access Pass	Day-use parking permit for all state and federal sites on Coast along Hwy 101 corridor in Oregon	Per Vehicle: Annual - \$35 Daily - \$3 to \$5	1-800-551-6949
Northwest Forest Pass	Parking permit at National Forest trailheads and other USFS sites	Per Vehicle: Annual - \$30 Daily - \$5	1-800-270-7504
Washington & Oregon Recreation Pass	Day-use parking on most state and federal lands in Oregon & Washington	Per Vehicle: Annual - \$20 (*In addition to Golden Eagle Passport, see below.)	1-800-551-6949
Golden Eagle Passport	Admission to USFS, NPS, BLM, USFWS developed day-use areas	Per Vehicle: Annual - \$65	1-888-467-2757

# **ATV Permits**

Your purchase of an ATV operating permit generates funds to develop and maintain ATV riding areas in Oregon. You must dis-



play the ATV permit if you operate an ATV in areas specifically designated for ATV use. There are three classes of ATVs

### Permit vendors

To find a permit vendor in your area, call 1-800-551-6949 or go to http://atv.prd.state.or.us/permits.php

### Class I Permit

### Defined:

- For vehicles 50" wide or less, AND
- Dry weight of 800 pounds or less.
- Have a saddle or seat ■ Travel on three or four tires

# Operating requiremen

- Have a valid driver's license, OR
- Have an ATV operator permit (this is not the operating permit described above. The operator permit can be obtained only by successfully completing an ATV safety education course), OR
- Be accompanied by someone 18 years or older who meets one of the above requirements.

### Class II Permit

- Defined:
   For vehicles more
- than 50" wide. OR
- Dry weight of more than 800 lbs... but less than 8,000 lbs.

## Operating requirements:

· A valid driver's license.


### Class III Permit

- For vehicles riding on two tires, **AND** Dry weight of less than 600 pounds
- Operating requirements:
- · Be at least 7 years old, AND
- Have a valid driver's license, OR
- Have a special ATV operator permit (this is not the same thing as the operating permit described above. The operator permit can only be obtained by successfully completing an ATV safety education course), OR
- Be accompanied by someone 18 years or older who meets one of the above requirements.
- Riders who are at least 7 but younger than 12 years old must have both an ATV operator permit and be accompanied by someone at least 18 years old that has a license or an ATV operator permit.

ORS 821.174 Prohibition on operating Class I or III all-terrain vehicle while driving privileges suspended. Notwithstanding any other provision of law, a person may not operate a Class I all-terrain vehicle or a Class III all-terrain vehicle while the persons' driving privileges are suspended or revoked. A person who violates this section is in violation of ORS 811.175 or 811.182, as appropriate. [1995.2.775 9].

Always check with enforcement officials in the area you wish to ride for any special requirements

Permit fee: \$10 (some vendors charge an extra .50)



# NORTH COAST **OHV SITES**



Toledo Unit Office 763 NW Forestry Road

Toledo, OR 97391

Phone: (541) 929-3266 or 95410 336-9419

LOCATION: 30 miles east of Newport on US Highway 20. **DESCRIPTION:** Many trails and roads are available for Class I and III ATVs. Ownership of land is divided between ODF and four private land owners.

COMMENTS: Detailed information is available a the Toledo Unit Office or by calling members of the Mt. Baber ATV Club – Stan at (541) 265-5656.



SEASON: All year



SAND LAKE RECREATION AREA

Hebo Ranger District Office

31525 Hwy 22 Hebo, OR 97122 Phone: (503) 392-3161

WEBSITE: www.oregoncoast.com/hebord/ **LOCATION:** Seventeen miles southwest of Tillamook and 6 miles north of Pacific City.

**DESCRIPTION:** Sand dunes offer easy to most difficult riding for Class I, II, and III ATVs.

**COMMENTS:** Fees for entry and camping. Map available from Hebo Ranger District Office.









# 3 Paragrama TILLAMOOK OHV AREA

Forest Grove District Office 801 Gales Creek Road Forest Grove, OR 97116 Phone: (503) 357-2191

4907 3rd Street Tillamook, OR 97141 Phone: (503)842-2545

WEBSITE: www.odf.state.or.us/TSF/ohv.htm LOCATION: State Hwy 6 between Portland and Tillamook. Four staging areas: Browns Camp, Jordan Creek, Diamond Mill, and Trask.

DESCRIPTION: The Browns Camp and Jordan Creek
OHV areas provide over 100 miles of easy to most difficult Class I, II and III trail opportunities for both begin-

COMMENTS: Campgrounds are nearby and may require a fee. Maps available for Browns Camp, Dia-mond Mill and Jordan Creek at Forest Grove and Tilla-mook offices or on website. No Map of Trask Area.





# UPPER NESTUCCA OHV AREA

Salem District Office 1717 Fabry Road SE 1717 Fabry Road SE Salem, OR 97306 Phone: (503) 375-5646

Tillamook Resource Area 4610 3<sup>rd</sup> Street 4610 3<sup>rd</sup> Street Tillamook, OR 97141 Phone: (503) 815-1100

LOCATION: The Upper Nestucca OHV Area is located in Oregon's Coast Range Mountains approximately 17 miles southwest of McMinnville and 9 miles north of Willamina.

**DESCRIPTION:** 23 miles of trails and 3 staging areas. COMMENTS: Area may be closed due to forest fire danger. Campgrounds are nearby and may require a fee. Map available at the Tillamook Resource Area Office.



# SOUTH COAST OHV SITES



5 BLUE RIDGE

Coos Bay District Office 1300 Airport Lane North Bend, OR 97459 Phone: (541) 756-0100

WERSITE: www or blm gov/coosbay/

LOCATION: About 15 miles southeast of Coos Bay **DESCRIPTION:** 12 miles of moderate trails and

COMMENTS: Trails developed in association with the South Coast Trail Riders Association. Please stay off trails when wet (Oct. - June).

Information available from Coos Bay BLM office and the www.coostrails.com website.

SEASON: All year.



6 CHETCO
SISKIYOU NATIONAL FOREST

Chetco Ranger District 539 Chetco Ave. Brookings, OR 97415 Phone (541) 412-6000

WEBSITE: www.fs.fed.us/r6/siskiyou/1trmap.htm LOCATION: East of Brookings in southern-most portion

DESCRIPTION: 2 trails are available for Class III ATVs.
DESCRIPTION: 2 trails are available for Class III ATVs.
Chetco Goge Trail is along the upper Chetco River
northeast of Brookings and Chimney Camp Trail is
a wooded trail southeast of Brookings on the Winchuck
River. Both trails steep with many switchbacks.
BIM encourages use on many miles of old logging
roads as alternative.

COMMENTS: Detailed information and maps are available at Chetco Ranger District Office.



SEASON: Spring, summer, fall.



7 HONEYMAN STATE PARK

# Honeyman State Park Office

Office Phone: (541) 997-3641 or (800) 551-6949 Reservation Phone: (800) 452-5687

WEBSITE: www.oregonstateparks.org/park\_134.php LOCATION: 3 miles south of Florence on

DESCRIPTION: Dunes access from H loop Oct. 1

- April 30. Campground with access to Oregon Dun National Recreation Area for Class I, II, and III ATVs

COMMENTS: Reservations for camping required. No trails within park, but nearby ODNRA access.





OREGON DUNES NATIONAL RECREATION AREA

Oregon Dunes NRA Office

WEBSITE: www.fs.fed.us/r6/siuslaw/oregondunes/

LOCATION: Florence, Winchester Bay, Spinreel, Hauser, and Horsefall access points.

DESCRIPTION: Sand dunes and trails offer easy to most difficult riding for Class I, II and III ATVs.

COMMENTS: Fees for day use and camping. No alcohol on the Dunes. Map available from Oregon Dunes NRA Office.









Gold Beach Ranger District 2927 Ellensburg Ave. Gold Beach, OR 97444 Phone: (541) 247-3600

WEBSITE: www.fs.fed.us/r6/siskiyou/

**LOCATION:** 35 miles northeast of Gold Beach near the town of Agnes. Check at Ranger Station in Gold Beach for trail details.

DESCRIPTION: 2 more difficult forest trails are available

COMMENTS: Detailed information and maps are available at Gold Beach Ranger District Office



SEASON: Illinois River trail is open in late summer. Pine Grove trail is open all year.



RILEY RANCH

Coos County Parks and Recreation

Coquille, OR 97423 Phone: (541) 396-3121 Ext. 354 or contact us by e-mail at coospark@co.coos.or.us

WEBSITE: www.co.coos.or.us/ccpark

LOCATION: Located between Hauser and Spinreel.

**DESCRIPTION:** 130 acre site adjacent to Oregon Dunes National Recreation Area. Site will have day-use parking. camping, RV sites and small trail system

COMMENTS: Being developed. Please contact





# SAUNDERS LAKE DUNE ACCESS

South Coast Trail Riders Phone: (541) 759-3601

LOCATION: Located between Hauser and Spinreel at

Crannog Rd.

**DESCRIPTION:** 15 acre, no fee access point to the Oregon Dunes National Recreation Area.

COMMENTS: Access is in a residential neighborhood. There is no street parking, no developed parking or other resources at this site. The sand road is narrow (8') and a moderate incline.





WINCHESTER OHV TRAILS

# Coos County Forest Office Coquille, OR 97423 Phone: (541) 396-3121

WEBSITE: www.or.blm.gov/coosbav/

LOCATION: About 15 miles south of Coos Bay on US 101 at milepost 251.

US 101 at milepost 251.

DESCRIPTION: Approximately 30 miles of trails of moderate difficulty using groomed trails and dirt road. COMMENTS. Area was developed by the South Coast Trail Riders Association and maintained by the Cook County Foreststy Department. Trails may be a bit narrow for Class I ATVs. Information and map available from Cook County Forest Office or the www.coostrails.com website.



## **INLAND OHV SITES**



13 COTTAGE GROVE

Cottage Grove Ranger Distri 78405 Cedar Parks Road Cottage Grove, OR 97424 Cottage Grove, OR 974 Phone: (541) 767-5000

WEBSITE: www.fs.fed.us/r6/umpqua/rec/hiking/trails/

LOCATION: About 35 miles southeast of Cottage Grove Take I-5 exit 174 and travel east on Row River Road. DESCRIPTION: 3 trails are available. The 4 mile Noon day Wagon Road #1405 is open for Class II ATVs.
Knott trail #1417 is 3.9 miles and Bohemia National

Recreation Trail is open only for Class III ATVs. COMMENTS: Detailed information is available at the Cottage Grove Ranger District Office.





# DIAMOND LAKE UMPQUA NATIONAL FORE

Diamond Lake Ranger District

WEBSITE: www.fs.fed.us/r6/umpqua/rec/hiking/trails/

COCATION: About 80 miles southeast of Roseburg on State Highway 138 north of Diamond Lake Ranger District Office.

**DESCRIPTION:** 4 trails are available for Class I ATVs. 3 trails are available for Class III ATVs.

COMMENTS: Detailed information and maps are available at Diamond Lake Ranger District Office.







Applegate Ranger District 6941 Upper Applegate Road Jacksonville, OR 97530-9314

Office Phone: (541) 899-3800 WEBSITE: www.fs.fed.us/r6/rogue/

**LOCATION:** About 30 miles southwest of Medford. Check at Ranger Station in Jacksonville for trail deta DESCRIPTION: 6 trails are available for Class III ATVs

**COMMENTS:** Detailed information and maps are available at Applegate Ranger District Office.





Galice Ranger District 200 NE Greenfield Rd.

Grants Pass, OR 97526 Phone: (541) 471-6500 WEBSITE: www.fs.fed.us/r6/siskiyou/2trmap.htm

LOCATION: About 15 miles west of Grants Pass near Galice on the Rogue River. DESCRIPTION: 8 trails are designated for use by

**COMMENTS:** Detailed information is available at the Galice Ranger District Office.



SEASON: Spring, summer, fall.



HUCKLEBERRY FLAT

NATIONAL FOREST

# Middle Fork Ranger District

46375 Highway 58 Westfir, OR 97492 Office phone: (541) 782-5202

WEBSITE: www.fs.fed.us/r6/willamette/ WESSILE: WWW.IS.ted.usrpo/wilamneute.
LOCATION: Approximately 31 miles east of Eugene on
Hwy 58. Take Westfir exit. Left after green bridge onto
Westfir Rd. About 2 miles into Westfir. Straight ahead at
red covered bridge for 14 miles on FS road 19 to road
1928. Take right on road.

**DESCRIPTION:** 33 miles of trails for Class I and III ATVs.

COMMENTS: Detailed information and mans available at the Middlefork Ranger District Office. Website does not have any trail information.



### **Sound Decisions:**

Regulations limit noise output from ATVs to maximum of 99 decibels at 20 inches from the exhaust opening Several areas, however, have **more** restrictive noise limits. Be sure to inquire at the local office if additional

### **Spark Arrester Regulations:**

Riding ATVs in forested areas require the use of US Forest Service-approved spark arrester exhaust systems, at least April 1 - October 31. However, some trail systems may have more restrictive dates. Check at the local agency's office to be certain about the exact dates

Riding areas may be closed due to extreme fire danger. Always check with local agencies.



# JOHN'S PEAK BUREAU OF LAND MANAGEMENT

Medford District Office 3040 Biddle Road

Medford, OR 97504 Phone: (541) 618-2200

WEBSITE: www.or.blm.gov/medford/

LOCATION: 10 miles west of Jacksonville in

**DESCRIPTION:** Over 14,000 acres of trails with varying degrees of difficulty. For Class I, II and III vehicles. COMMENTS: Map available from Medford BLM office. Jointly maintained with BLM by the Motorcycle Riders Association.





# McGREW 4WD TRAIL SISKIYOU NATIONAL FOREST

# Illinois Valley Ranger District

Cave Junction, OR 97523 Phone (541) 592-4000

WEBSITE: www.fs.fed.us/r6/siskiyou/

LOCATION: Approximately 15 miles southwest of Cave Junction on US 199.

DESCRIPTION: Twenty miles of 4WD trail for the very experienced driver. Area is remote and should not be attempted alone. Lots of rock and mud. Only for experienced 4WDs.

COMMENTS: Primitive campground (Sourdough Camp) at end of trail. No facilities. No NW Forest Pass required. Map available from local USFS office.





# NORTH UMPQUA UMPQUA NATIONAL FOREST

North Umpqua Ranger District 18782 North Umpqua Highway Glide, OR 97443 Phone: (541) 496-3532

WEBSITE: www.fs.fed.us/r6/umpqua/rec/hiking/trails/

LOCATION: 16 miles east of Roseburg on

DESCRIPTION: 9 more difficult trails for Class III ATVs. COMMENTS: Detailed information is available at the North Umpqua Ranger District Office.

**6** P



# PROSPECT ROGUE RIVER NATIONAL FOREST

Prospect Ranger District 47201 Highway 62 Prospect, OR 97536-9724 Phone (541) 560-3400

WEBSITE: www.fs.fed.us/r6/rogue/

LOCATION: 40 miles northeast of Medford on

**DESCRIPTION:** Many trails and roads are available for Class I, II, and III ATVs. Woodruff Play Area is

COMMENTS: Detailed information and maps are available at the Prospect Ranger District Office.





SANTIAM PASS
WILLAMETTE NATIONAL FOREST

McKenzie Ranger District

57600 McKenzie Hwy McKenzie Bridge, OR 97413 Phone: (541) 822-3381

WEBSITE: www.fs.fed.us/r6/willamette **LOCATION:** Approximately 90 miles east of Eugene and 50 miles west of Bend on top of Santiam Pass on US 20.

**DESCRIPTION:** 1500 acres of trails and roads in Cascade Mountains for Class I, II and III ATVs. COMMENTS: Information is available from local USFS office or at Hoodoo Ski Bowl.







# SHOTGUN CREEK OHV AREA BUREAU OF LAND MANAGEMENT

### Eugene District Office

2890 Chad Drive Eugene, OR 97408 Phone: (541) 683-7578 or toll free 1 (888) 442-3061

WEBSITE: www.edo.or.blm.gov/

LOCATION: From I-5 take I-105 east (Springfield) to 42nd Street exit, go north and follow Marcola Road for 12 miles through Marcola to Shotgun Creek Park.

DESCRIPTION: About 6.000 acres of trails with varying degrees of difficulty using power line rights-of-way. Checkerboard ownership. Be sure ivate property

COMMENTS: Area is under development and should be ready soon. Dispersed camping on site. Information is available from Eugene BLM office.





# CENTRAL OHV SITES



# CHRISTMAS VALLEY SAND DUNES LAKEVIEW DISTRICT

Lakeview Resource Area 1300 S. G Street, HC10 Box 337, Lakeview, OR 97630 Phone: (541) 947-2177

WEBSITE: www.or.blm.gov/Lakeview/LKVWRA/

LOCATION: Approximately 80 miles southeast of Bend and 80 miles north of Lakeview near the tow of Christmas Valley.

**DESCRIPTION:** Over 8000 acres of sand dunes with easy to most difficult riding opportunities.

COMMENTS: Map available from Lakeview BLM office



SEASON: All year muddy access in winter



# 25 CRANE MOUNTAIN FREEMONT NATIONAL FOREST

# Lakeview Ranger District Office

Highway 395 N HC 64 Box 60 Lakeview, OR 97630 Phone: (541) 947-3334

WEBSITE: www.fs.fed.us/r6/fremont/rogs/crnmtn.htm LOCATION: Ten miles south of Lakeview off of US 395 DESCRIPTION: 8 miles of Class I and III trails.

COMMENTS: No facilities. Parking. Map available from local USFS office.



SEASON: Spring, summer, fall.



# EAST FORT ROCK DESCRIPTION NATIONAL FOREST

Bend/Ft. Rock Ranger District Office 1230 NE 3rd St., Suite A-262

Bend, OR 97701 Phone: (541) 383-4000, 24-hour hotline (541) 383-4010

WEBSITE: www.fs.fed.us/r6/centraloregon/recreation/cohvops/efrindex.shtml

LOCATION: Approximately 21 miles east of Bend

DESCRIPTION: 318 miles of easy to most difficult trails.

COMMENTS: Free dispersed camping on site. Map

available from Bend Office ♠ ♠ P ▲ ††







# EDISON BUTTE DESCRIPTION DESCRIPTION DESCRIPTION DESCRIPTION DESCRIPTION DE LA COMPANION DE LA

Bend/Ft. Rock Ranger District Office 1230 NE 3rd St., Suite A-262 Bend, OR 97701 Phone: (541) 383-4000, 24-hour hotline (541) 383-4010

WFBSITE: www.fs.fed.us/r6/centraloregon/cohvop

LOCATION: 8 miles west of Bend on State Hwy 46 DESCRIPTION: 25 miles of more difficult trails **COMMENTS:** Free dispersed camping on site. Map available from Bend Office.







# GREEN MOUNTAIN

## Prineville Ranger District Office

Prineville, OR 97754

Phone: (541) 416-6500, 24-hour hotline (541) 383-4010

WERSITE: www.fs.fed.us/rfi/centraloregon/cohyons LOCATIONS: Approximately 15.5 miles north

DESCRIPTION: 8 miles of more difficult trails.

COMMENTS: Free dispersed camping on site. Map available from Prineville Ranger District Office.







HENDERSON FLAT OCHOCO NATIONAL FOREST

### Crooked River National Grassland

813 SW Hwy 97 Madras, OR 97741

Phone: (541) 416-6640, 24-hour hotline (541) 383-4010

WEBSITE: www.fs.fed.us/r6/centraloregon/cohvops LOCATION: From Terrabonne take US 97 two miles north of Crooked River Gorge. Turn East on Park Lane for 2 miles and then take Forest Road 57 for 1 mile to staging area.

DESCRIPTION: 15.5 miles of trails from easy to

COMMENTS: Free dispersed camping on site. Map available from Madras office.





P.O. Box 596 Klamath Falls, OR 97601 Phone: (541) 822-1098

LOCATION: Approximately 20 miles southwest of Klamath Falls through the town of Keno on State Hwy 66.

**DESCRIPTION:** Over 20 acres of riding areas for ass I II and III ATVs COMMENTS: Map available from on site office





Barlow Ranger District Bear Springs Work Center 73558 Highway 216 Maupin, OR 97037 Phone: (541) 467-2291

WEBSITE: www.fs.fed.us/r6/mthood/

LOCATION: Approximately 60 miles southeast of Portland near Maupin.

DESCRIPTION: 50 miles of Class I and III ATV trails in COMMENTS: Information is available from local USFS



# MILLICAN VALLEY BUREAU OF LAND MANAGEN

Prineville District Office

Prineville, OR 9754 Phone: (541) 416-6700, 24-hour hotline (541) 383-4010

WEBSITE: www.fs.fed.us/r6/centraloregon/cohvops **LOCATION:** Approximately 25 miles southeast of Bend on both sides of US 20 near the town of Millican.

on both sides of US 20 near the town of Millican.

DESCRIPTION: 240 miles of easy to most difficult trails.

3 staging areas and 1 play area at North Millican.

3 staging areas in South Millican.

1 staging area and 1 play area at Millican Plateau.

1 play area at the ODOT Pit.

COMMENTS: Free dispersed camping on site. Map available from Prineville Office.



SEASON: North Millican - May thru November. South Millican - August thru November Millican Plateau - All year.



# Prineville District Office

93050 NE Third Street Prineville, OR 97754 Phone: (541) 416-6700, 24-hour hotline (541) 383-4010

WEBSITE: www.fs.fed.us/r6/centraloregon/cohvops LOCATION: 26 miles south of Bend to

**DESCRIPTION:** Beginner and advanced play area with 3.5 miles of trails. COMMENTS: Free dispersed camping on site. Map available from Madras BLM office.



# **EASTERN OHV SITES**



BLUE MOUNTAIN OHV TRAIL

Unity Ranger District

WEBSITE: www.fs.fed.us/r6/w-w/rog/ohv/ohv-901.html LOCATION: 8 miles west of Unity on Hwy 26.

DESCRIPTION: 60 miles of 50 inch wide trail designed for Class 1 and III ATVs. Three staging areas: Oregon Campground on Hwy 26; Elk Creek Campground west of Unity; Blue Springs Summit on County Rd 24.

COMMENTS: Map available from local USFS offices



SEASON: Summer and fall.



GLACIER OHV AREA MALHEUR NATIONAL FOREST

Prairie City Ranger District

Prairie City, OR 97869 Phone: (541) 820-3311

WEBSITE: www.fs.fed.us/r6/malheur/info/pc.htm LOCATION: 20 miles southwest of Unity.

**DESCRIPTION:** 6 trails totaling 26 miles for Class I and III ATVs from easy to most difficult.

COMMENTS: Map available from local office or website





JOHN DAY AREA
MALHEUR NATIONAL FOREST

Blue Mountain Ranger District

431 Patterson Bridge Rd. John Day, OR 97845 Phone: (541) 575-3000

WEBSITE: www.fs.fed.us/r6/malheur/

**LOCATION:** Davis Creek Trail, Fields Peak Trail, and Nipple Butte Trail - totaling 16 miles.

DESCRIPTION: 3 more difficult trails totaling 16 miles COMMENTS: Maps available from local USFS offices.



nmer and fall



MORROW COUNTY TRAILS RROW COUNTY PUBLIC WORKS

Morrow County Public Works P.O. Box 428 Highway 74 Lexington, OR 97839 Phone: (541) 989-9500

WEBSITE: www.morrowcountyparks.org

LOCATION: 20 miles south of Heppner near Hardman **DESCRIPTION**: Over 100 miles of Class I, II and III ATV trails.

COMMENTS: Camping facilities available nearby. Map available from local Morrow County Public Works.







MT. FANNY
WALLOWA-WHITMAN
NATIONAL FOREST

La Grande District Office 3502 Hwy 30 La Grande, OR 97850 Phone (541) 963-7186

WEBSITE: www.fs.fed.us/r6/w-w/recreation/ohv/ breshears-ohv.shtml

LOCATION: Twenty miles east of La Grande near Cove DESCRIPTION: Fifteen miles of Class I and III trails.

**COMMENTS:** No facilities. Map available from local USFS office



SEASON: All year



UPPER WALLA WALLA

Walla Walla Ranger District Office

1415 West Rose Street Walla Walla, WA 99362 Phone: (509) 522-6290

WEBSITE: www.fs.fed.us/r6/uma/

**LOCATION:** Twelve miles east of Milton-Freewater up Walla Walla River road to Harris Park.

**DESCRIPTION:** Forty miles of Class III trails.

COMMENTS: Map available from local USFS office.





VIRTUE FLAT
BUREAU OF LAND MANAGEMENT

Vale District Office

WEBSITE: www.or.blm.gov/vale/Recreation/virtue-

LOCATION: Approximately 11 miles east of Baker City on State Hwy. 86

**DESCRIPTION:** Over 5,000 acres of trails with varying degrees of difficulty on rolling hills and sagebrush.

COMMENTS: Information available from Vale BLM office





WEST END (SUNFLOWER)

Heppner Ranger District Office PO Box 7

Heppner, OR 97836 Phone: (541) 676-9187

WEBSITE: www.fs.fed.us/r6/uma/heppner/ohvarea.htm

LOCATION: Northwest of John Day near the town of

**DESCRIPTION:** 91,000 acres open to Class I and III ATVs with all degrees of difficulty.

COMMENTS: Full facilities available at nearby campgrounds. Map available from local USFS office

**ॐ** 🗞





42 WINOM-FRAZIER UMATILLA NATIONAL FOI WALLOWA-WHITMAN NATIONAL FOREST

North Fork John Day Ranger District

P.O. Box 158 Ukiah, OR 97880 Phone: (541) 427-3231

La Grande Ranger District 3502 Hwy 30 La Grande, OR 97850 Phone: (541) 963-7186

WEB SITE: www.fs.fed.us/r6/w-w/recreation/ohv/ohv

LOCATION: 35 miles west of La Grande, and 12 miles east of Ukiah. Access south of Highway 244 or from FS Road 52.

DESCRIPTION: 140 miles of trails. Easy to most difficult. COMMENTS: Campgrounds nearby, restrooms. Map available from local USFS.



## **Your ATV Funds at Work**

### ATV PROGRAM OVERVIEW

The intent of the ATV grant program is to provide opportunities for off-highway vehicle recreation. The ATV grant program is designed to supplement projects and is not intended to be the sole source of projects and is not intended to be the sole source of funding for ATV projects. Funds are allocated through the ATV grant program to eligible sponsors, which include managers of publicly and privately held land, registered OHV clubs, non-profit organizations, and law enforcement agencies.

### ATV ACCOUNT ALLOCATION COMMITTEE (AAC)

The seven voting and four non-voting members on the ATV-AAC represent Oregon OHV users and serves as an advisory committee to OPRD for the purpose of recommending OHV grant funding. The committee members represent all three classes of ATV vehicles.

### ATV FUNDING

The ATV sticker you purchase for your ATV is used to help provide you with areas to ride. Funding comes solely from ATV users and unrefunded fuel taxes from ATV users.

### TYPES OF PROJECTS

Development: New trail construction, bridges, trail signs, restrooms, shower facilities (Siltcoos campground ODNRA) and many campgrounds and staging areas such as Browns Camp, Bull Run (ODNRA), and Mt. Baber were funded with ATV dollars.

Law Enforcement: Officers are funded to help ensure that your riding trip is safe and enjoyable. Not only do they make sure that riders play by the rules, but they help deter illegal activities in Offi Arraeas, such as theft, vandalism and drug activity. Most of the officers you see can provide you with up-to-date area information or a map.

First Aid Services: ATV dollars help provide resources to assist in remote rescues. On the dunes, where ambulances cannot reach, special sand rails have been purchased to help retire patients. In other areas, funds are used for trail patrols during busy times.

Acquisition: Land can be purchased or leased for ATV riding development. For example, 6200 acres was purchased in Morrow County in 2003. Already 100-plus miles of newly developed trails and a new camping/ staging area are available for visitors.

Operation and Maintenance: Many riding areas need some kind of maintenance. Trails need to be cleared after winter storms. ATV dollars have paid for OHV trail maintenance including Tillamook State Forest and the Millican Valley. Some areas need trail dozers and excavators to remove whoops, reconstruct water bars, and groom trails, which makes the trail more fun to ride and helps protect the environment.

Safety and Education: ATV funds help teach people to ride safely and properly. Grant dollars help pay for children under the age of 16 to receive motorcycle or ATV training at a reduced cost. The development of the safety training center in Tillamook is also an example of an ATV grant project.

## **Equipment** Requirements

ors of Class I and III ATVs that are younger than 18 must wear a Department of Transport approved helmet.

### Mufflers

Mufflers
In Oregon, they must be maintained at 99 decibels.
Lower levels are required at Sand Lake (97 dB) and the
Oregon Dunes National Recreation Area (93 dB).

# **Lights**Must be used in limited visibility, such as before sunrise, after sunset, or when you cannot see clahead for 100 feet.

Flags
Displayed nine feet above ground are required when riding on sand (Sand Lake, Oregon Dunes Christmas Valley).

Christmas vauey.

Brakes
Working brakes are required.

Windshield Wipers
Are required on any vehicle equipped with a windshield.

Spark Arrester
US Forest Service approved spark arrester for Class I or

Check with the land manager in the areas you plan to ride on. They may also have additional requirements.

# ATV Rules

Alcohol and Drugs You cannot operate an ATV while under the influence of alcohol or drugs.

of alcohol or drugs.

Animals

It is against the law to run down, harass, chase or annoy any game or domestic animal or bird while operating an ATV.

Crossing Highways

You may cross a highway 100 feet away from intersections, at a 90 degree angle, and after making a complete stop. You must yield right-of-way to all other traffic.

Crossing Railroad Tracks

You may cross railroad tracks only at established crossings.

Fire Restrictions

Make sure you check current fire restrictions. Areas may restrict riding to roads only or close the entire area to ATV use during fire season. Use care with campfires.

During fire season campfires may be restricted to camperounds only or even hanned all together. Never leave a fire unattended. Most areas require that passenger vehicles carry a shovel and fire extinguisher or water.

Dangerous Operation

Dangerous Operation
You must operate your ATV safely at all times.
You cannot ride in a way that endangers other people or property.

people or Indoesty

Enforcement officers

Most OHV riding areas employ law enforcement officers
to partol areas. State police, sheriff deputies, USFS and
BLM rangers have authority to issue citations and make
arrests. Citations may be issued to parents of children
under 18 years of age. Make sure you have a fun trip
and obey the rules.

Environment

Environment
You are not to expose the underlying soil or vegetation, or injure, damage or destroy trees or growing crops.
Firearms and Bows
You cannot operate an ATV with a loaded firearm in your possession. The same applies to a bow and arrow, unless all arrows are in a quiver.

Hunting
You may not hunt from an ATV. You may use the
ATV for transportation but you must stay on trails,
keep all firearms unloaded, and when shooting game,
be completely off of the ATV.

Out-of-State ATVs

Permits are available from OPRD for a visitor from a state that does not have an ATV registration law. The permit is \$10.

# Property Damage Responsibilities

1. Operaty Damage Responsibilities.
The operator or owner (if the machine was used with the owner's permission) is liable for three times the amount of damage caused to trees, shrubs, growing crops, or other property injured as a result of travel by an ATV or snowmobile over the property involved.
Sneed

Speed
You must travel at a speed that is reasonable for the existing trail, traffic and weather conditions, and obey



The ATV Safety Institute (ASI) is a non-profit organization promoting safe and responsible use of motorcycles and ATVs. They offer courses that

emphasize safety and courtesy Call ASI for more information a 1(800) 877-2887 or visit



## Motorcycle Safety Foundation's Dirt Bike School:

The Motorcycle Safety Foundation (MSF) offers "The Dirt Bike School" to train Class III ATV riders in proper riding techniques, emphasizing safety

For information call MSF at 1(877) 288-7093 or visit www.dirtbikeschool.org



